ARTICLE



Multiscale Investigation of Water Chemistry Effects on Fish Guild Species Richness in Regulated and Nonregulated Rivers of India's Western Ghats: Implications for Restoration

Vidyadhar Atkore* 🝺

Suri Sehgal Centre for Biodiversity and Conservation, Ashoka Trust for Research in Ecology and the Environment, Royal Enclave, Srirampura, Jakkur Post, Bangalore, Karnataka 560064, India; Manipal Academy of Higher Education, Madhav Nagar, Tiger Circle, Manipal, Karnataka 576104, India; and World Wide Fund for Nature, Karnataka State Office, 3rd Floor, 116 Margosa Road, Malleshwaram, Bangalore, Karnataka 560003, India

Nachiket Kelkar

Suri Sehgal Centre for Biodiversity and Conservation, Ashoka Trust for Research in Ecology and the Environment, Royal Enclave, Srirampura, Jakkur Post, Bangalore, Karnataka 560064, India; and Manipal Academy of Higher Education, Madhav Nagar, Tiger Circle, Manipal, Karnataka 576104, India

Shrinivas Badiger

Centre for Environment and Development, Ashoka Trust for Research in Ecology and the Environment, Royal Enclave, Srirampura, Jakkur Post, Bangalore, Karnataka 560064, India

Kartik Shanker

Centre for Ecological Sciences, Indian Institute of Sciences, 3rd Floor, Biological Science Building, Bangalore, Karnataka 560012, India

Jagdish Krishnaswamy

Suri Sehgal Centre for Biodiversity and Conservation, Ashoka Trust for Research in Ecology and the Environment, Royal Enclave, Srirampura, Jakkur Post, Bangalore, Karnataka 560064, India; and Manipal Academy of Higher Education, Madhav Nagar, Tiger Circle, Manipal, Karnataka 576104, India

Abstract

Tropical rivers across the world are experiencing rapid degradation and loss of fish species due to flow regulation, pollution, and other anthropogenic pressures. Knowledge of how flow alterations at different scales affect tropical fish diversity remains limited, especially in terms of how resulting changes in water chemistry affect fish communities. We investigated fish guild composition and responses of guild richness to water chemistry in 120 river segments with and without local-scale water removals and pollution. This included two regulated subbasins (with flow regulation by barrages and large-scale water diversions) and two nonregulated subbasins (flows not regulated by these barriers) in India's Western Ghats. Using multivariate ordination and regression models, we identified covariates related to water chemistry and environmental characteristics that explained differences in fish species composition and species richness of three water column position-based fish guilds in the study area. At the subbasin scale, effects of water chemistry were found between segments with and without water removals or pollution in both regulated and nonregulated subbasins. Guild-

wise species richness, especially of surface-dwelling fishes, was positively correlated with water temperature and total dissolved solids across regulated and nonregulated subbasins. In regulated subbasins, total alkalinity was positively correlated with species richness of bottom-dwelling and mid-column-dwelling fishes. Landscape-scale flow alterations and degree of flow regulation by river barriers significantly influenced fish composition and species richness over and above local water withdrawal or pollution. River restoration at both the local (segment) and landscape (basin) scales is crucial for fish conservation. To sustain fish guild diversity, maintenance of ecological flow regimes downstream of barriers needs to receive priority over mitigating local disturbances in regulated river catchments of the Western Ghats.

Freshwater is vital to sustaining biodiversity as well as human wellbeing (Baron et al. 2003; Dudgeon et al. 2006; Vorosmarty et al. 2010), but freshwater ecosystems are among the most affected by anthropogenic impacts across the globe (Dudgeon 2010; Strayer and Dudgeon 2010; Vorosmarty et al. 2010). As a result, a high proportion of riverine biodiversity is highly threatened, especially freshwater fishes (more than 5,000 species worldwide), according to the International Union for Conservation of Nature (IUCN; Dudgeon 2000; Nel et al. 2007; Darwall et al. 2008; Moreno and Rodriguez 2010; Reid et al. 2013). Tropical river fishes are affected by hydrological barriers, such as dams, barrages, and other forms of flow regulation. Reduction in flows or other aberrations can lead to minor to major changes in water chemistry, to which river fishes might be sensitive. River fishes are also threatened by local water withdrawals for irrigation and by water pollution from domestic waste, sewage, and agrochemical runoff (Tejerina-Garro et al. 2005; Kanno and Vokoun 2010; Winemiller et al. 2016). Such local disturbances are often strongly related to the degree of catchment regulation, with highly regulated basins also being more polluted and disturbed, thereby impacting biodiversity (Jackson et al. 2001; Kanno and Vokoun 2010; Mims and Olden 2013; Shen et al. 2017). This makes it important to assess the independent and combined impacts of flow regulation (at the landscape level) and water removal (at the local level) on water chemistry and, in turn, freshwater fish diversity and ecosystem services (fisheries), which are not well understood in many tropical freshwater ecoregions (Bunn and Arthington 2002; Moreno and Rodriguez 2010; Poff and Zimmerman 2010).

Stream fish communities are influenced by both biotic factors (competition and predation) and abiotic factors (catchment characteristics, channel morphology, discharge, habitat heterogeneity, water chemistry, changes in land use patterns, and human activities) at local, regional, and basin scales (Schlosser 1991; Chapman 1996; Matthews 1998; Gido and Jackson 2010; Sannadurgappa 2010; Pease et al. 2011; Atkore 2017), but the relative importance of these factors for influencing fish assemblages is still uncertain (Pease et al. 2011). Hydrological barriers disrupt the longitudinal and lateral connectivity of river systems (Vannote et al. 1980; Pringle 2001), often with highly negative

impacts on fish communities (Poff and Allan 1995; Malmqvist and Rundle 2002; Konar et al. 2013). These barriers have both immediate as well as long-term effects on the life histories of fishes (Vasconcelos et al. 2014). Hydrological barriers and impoundments due to dams, barrages, and reservoirs may benefit some generalist (and particularly invasive) fish species (Chu et al. 2015); however, they negatively affect the overall diversity and abundance of native and endemic fish species as well as their life history traits, survival, and breeding success (Dudgeon 2000; Pringle 2001; Mims and Olden 2012, 2013; Reid et al. 2013).

Apart from hydrological, environmental, and biological factors, anthropogenic disturbances, such as land use changes or water removals, can also influence fish communities (Gilliam et al. 1993; Jackson et al. 2001; Kanno and Vokoun 2010). Local water withdrawals, pollution, excessive fishing, and substrate mining pose additional threats to fish breeding habitats in regulated hill streams and rivers of the Western Ghats (WG) region, a global biodiversity "hot spot" in Peninsular India that harbors significant endemic fish species richness and diversity (Daniels 2002). Local disturbances can directly affect fish communities or the impacts of local disturbances can be aggravated by flow regulation at the catchment scale. Thus, it becomes difficult to separate local anthropogenic effects from correlated larger basin-scale effects-especially in terms of influences on water quality-to prioritize conservation efforts. Hence, there is a need to generate knowledge on how changes in water chemistry affect freshwater fish diversity across multiple scales in tropical river systems in India (Bhat 2002; Rao 2016; Atkore 2017).

Earlier studies on fish diversity have described functional responses of fish guilds to riverine habitat gradients or stream characteristics (De Silva et al. 1979; Bhat 2004; Weliange and Amarsinghe 2007; Johnson and Arunachalam 2012; Oliveira et al. 2012; Chakrabarty and Homechaudhuri 2013). In India, despite a highly diverse freshwater fish fauna and numerous taxonomic studies, factors driving persistence of various fish guilds in hydrologically altered and human-modified river systems remain less studied (Jayaram 2010; Kundu et al. 2014; Atkore et al. 2017; Grubh and Winemiller 2018; Jumani et al. 2018). Guild-based approaches can provide an intuitive understanding of the functional responses of fish communities to alterations (Villéger 2008) and can help to develop a broad understanding of the impacts of river modification on fishes (Mouillot et al. 2013). Previous studies have shown that fish communities partition habitat space based on their ecomorphology, stream substrate use (Bhat 2005; Johnson and Arunachalam 2010), rainfall events (Grubh and Winemiller 2004, 2018), and elevational gradients (Raghavan et al. 2008). Flow-regulated rivers (with dams/barrages) in the WG differed substantially from nonregulated rivers (without dams/barrages) in fish assemblage structure (Bhat and Magurran 2007). Recently, a study on small hydropower projects in the WG showed that dewatering and changes in daily natural flow regimes negatively affected the abundance, size structure, and diversity of many fish species (Jumani et al. 2018). Atkore et al. (2017) showed that river fish species recovered as a function of distance from upstream hydrological barriers. These studies did not quantify the effects of water chemistry and environmental covariates in relation to flow regulation and local effects, which was the focus of the present study.

For this study, we defined regulated river subbasins (RSBs) as catchments with flow regulation by barrages and large-scale water diversions, and we defined nonregulated river subbasins (NRSBs) as those not regulated by these barriers and maintaining near-natural flows. Both RSBs and NRSBs can be subject to local effects of disturbance by human activities unrelated to flow regulation (e.g., fishing, pollution, local water withdrawals, etc.). Based on comparisons of RSBs and NRSBs, our current study addressed three questions: (1) "How do fish guild richness and composition vary across RSBs and NRSBs?"; (2) "How do water chemistry and other environmental variables differ between (a) RSBs and NRSBs and (b) across sites with and without local water removal/human disturbance in RSBs and NRSBs?"; and (3) "How does fish guild richness respond to water chemistry and other environmental variables across segments in the different basins?"

Based on predictions from previous studies (Brasher 2003; Merz 2013; Macnaughton et al. 2016), we hypothesized that river segments in RSBs would have higher temperatures and poorer water quality indices than river segments in NRSBs, which in turn would have variable effects on the fish species richness of different guilds. We predicted that surface-dwelling (SD) fishes would be more sensitive to changes in water chemistry and temperature than mid-column-dwelling (MCD) and bottom-dwelling (BD) fish species. To test this, we quantified the species richness of fish guilds (based on position in the water column) in response to differences in water chemistry within and between RSBs and NRSBs and across sites with local impacts of pollution and water withdrawals. We discuss the implications of our findings for mitigating the effects of flow regulation, prioritizing fish conservation in river habitats, and developing guidelines to maintain ecological flow regimes for fish conservation in India's WG and similar tropical river basins elsewhere.

METHODS

Our sampling unit was the river segment, defined as a stream reach of approximately 150 m in length with one or more instream riverine habitats (run, riffles, or pools). We adopted a guild-based approach to assess the ecological responses of fish species richness in three guilds (based on position in the water column) to differences in water chemistry across regulated river segments (by hydrological barriers) and nonregulated river segments (without hydrological barriers) as well as from local water withdrawal and pollution effects (Chapman 1996; Wei et al. 2009; Mantel et al. 2010; Muller et al. 2011). Our exploratory investigation was conducted in hill streams of two RSBs and two NRSBs within the central WG of India. For the study, we used the definition of a "guild" as "a group of fish with significant overlap in multidimensional resource niche space" (Simberloff and Tamar 1991; Wilson 1999). River barriers were defined as "anthropogenic modifications of river flow regimes by dams or barrages" (Bunn and Arthington 2002).

Study Area Description

The study was conducted in the states of Karnataka and Goa in the central WG of India from 2011 to 2014 (Figure 1; Tables S.1.1 and S.1.2 available in the Supplement in the online version of this article). The WG mountain range along the western coast of India is a distinct zoogeographical subdivision of Peninsular India (Bhimachar 1945) and is a part of the WG-Sri Lanka global biodiversity hot spot and world heritage site (Cincotta et al. 2000; Das et al. 2006). It is also a highly populous biodiversity hot spot, witnessing intense anthropogenic pressure on freshwater ecosystems from irrigation dams, hydropower projects, mining, agricultural intensification, and destructive fishing activities (Collins et al. 2012; Atkore 2017). We conducted fish sampling across two RSBs (Malaprabha River and Mhadei [also known as Mahadayi or Mandovi] River) and two NRSBs (Tunga and Bhadra rivers). The Malaprabha and Mhadei rivers originate from the same hill range at an elevation of 760 m above mean sea level (AMSL) bordering the states of Karnataka and Goa. The headwater catchments of the Malaprabha and Mhadei rivers are dominated by tropical moist evergreen forests, and the downstream plains are mostly covered by open scrub forests and agricultural land. These subbasins receive most of their annual precipitation during the southwest monsoon between June and September. In upper catchments of the Malaprabha River, the annual rainfall varies between 2,000 and 3,500 mm and the average annual

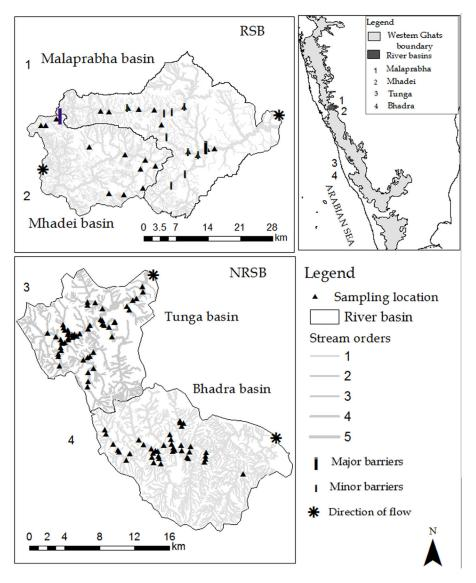


FIGURE 1. Sampling locations in the four subbasins of India's central Western Ghats (RSB = regulated river subbasins; NRSB = nonregulated river subbasins).

stream discharge recorded at the Khanapur gauging station for the year 2007 was approximately 450 m^3 /s. Annual rainfall in the upper catchments of the Mhadei River varies from 1,800 to 3,500 mm, and average annual river discharge measured at Ganjem for the year 2007 was about 55 m^3 /s (Ibrahampurkar 2012; Water Resource Development Organization, Karnataka and Goa, unpublished data).

River Flow Data

Data on river discharge were obtained for the Malaprabha River subbasin (1976–2007) and the Mhadei River subbasin (1979–2013; Table S.2). We also extracted daily rainfall (mm) time series data from the APHRODITE (Asian Precipitation–Highly Resolved Observational Data Integration towards Evaluation) data set and estimated basin average annual rainfall from 1979 to 2007 for the Malaprabha River subbasin and from 1979 to 2013 for the Mhadei River subbasin (Table S.2; Figure S.1 available in the Supplement in the online version of this article; and see associated references).

There are numerous check dams and barrages built on both rivers to store flows from the headwater catchments for irrigation (Ibrahampurkar 2012). A massive interbasin water transfer project has been constructed on headwater tributaries of the Mhadei River subbasin to divert 1,038.09 million cubic meters of water annually into the Malaprabha River subbasin for domestic water supply to towns and villages in northern Karnataka (Water Dispute Tribunal 2018). This diversion is likely to threaten fish species in both subbasins. In the last two decades, the cropping pattern in the Malaprabha River catchment has also drastically shifted from rain-fed crops, such as millets and pulses, to water-intensive crops, such as sugarcane, vegetables, and oilseeds. As a result, water extraction from the river and aquifer has intensified (Heller et al. 2012), affecting streamflows during both the monsoon and the dry season. Pollution in the river due to municipal wastewater and agrochemical residues from agricultural fields have lowered river fish productivity according to local communities in the area. Other local disturbances to stream biota are from intensive instream fishing and sandboulder mining (Atkore et al. 2017).

The nonregulated Tunga and Bhadra River subbasins flow through the Chikkamagaluru, Dakshina Kannada, and Udupi districts of Karnataka. The headwater streams originate at an elevation of 1,160 m AMSL in Kudremukh National Park. The region receives more than 6,000 mm of rainfall annually (Krishnaswamy et al. 2006). These subbasins have evergreen forests in the headwaters, whereas downstream reaches have mixed land uses comprising paddy fields and coffee plantations.

Ethics Statement

We obtained legal research permissions from the Karnataka Forest Department and the Goa Forest Division to conduct this study, and we adhered to their ethical guidelines and standardized methods for fish and water sample collections. We followed standard guidelines as prescribed by the Committee for the Purpose of Control and Supervision of Experiments on Animals, India (http://cpcsea.nic.in/Auth/index.aspx). In addition, we followed guidelines for wild fishes as prescribed by the American Fisheries Society and American Society of Ichthyologists and Herpetologists (2003). Fewer than five individuals were collected for identification of unknown fish species. They were fixed in 4% formaldehyde and later transferred to 70% ethyl alcohol for confirmatory taxonomic identification. For rare species, we collected no more than two individuals as a precaution based on IUCN guidelines for the collection of threatened species (IUCN 2011). Other fishing gears, such as gill nets and electrofishing, were not employed for sampling in this study due to their negative impacts on fish reproduction (Snyder 2003) and mortality of small fish and macroinvertebrates. Electrofishing is also prohibited in protected areas under India's Wildlife Protection Act of 1972; a Karnataka Forest Department order (Annexure Government Order FEE-404-FWL-2014; January 20, 2015); the Karnataka Inland Fisheries (Conservation, Development, and Regulation) Act of 1996; and the Goa, Daman, and Diu Fisheries Rules of 1981.

Fish Sampling Protocol

Fish communities were sampled, and data on corresponding environmental variables were collected from 150m-long river segments across the four subbasins. Habitats within river segments chosen for sampling included pool, run, and riffle habitats that fish utilize at different stages of their life cycle (Schlosser 1991; Haur and Lamberti 2007). The chosen river segments located in both RSBs and NRSBs had similar elevation ranges (600–930 m AMSL), land uses, stream orders (2-6), and habitat characteristics (pools, runs, and riffles) to control for the effects of these variables on species turnover. At each of these river segments, fish sampling was conducted by using cast nets $(0.5 \times 0.5$ -cm mesh, 1.7 m deep; and 1.1- \times 1.1-cm mesh, 2.8 m deep). Cast nets were preferred over other fishing methods because they are known to provide better coverage and capture of different fish guilds (irrespective of position in the water column) in WG rivers (Abraham and Kelkar 2012: Han et al. 2016). Furthermore, cast nets constitute a nondestructive fishing technique with the lowest fish mortality among competing intensive methods (Johnson and Arunachalam 2010; Abraham and Kelkar 2012; Ahmad et al. 2013). However, cast nets do have some limitations; for instance, they may be inefficient for sampling bottom dwelling fish at depths greater than 2.5–3.0 m.

We acknowledge that there are tradeoffs in choice of nets and gears for fish sampling based on efficiency and coverage and that the literature on stream fish sampling recommends electrofishing techniques to achieve catch efficiency and stream coverage. However, we chose to use cast nets for sampling due to adverse impacts of electrofishing on stream invertebrates and endemic fishes, the issue of high costs, and legal and ethical considerations (Snyder 2003). Ease of operation, relatively high sampling efficiency, and portability also enable cast nets to provide better access to sampling locations and habitats in relatively remote river reaches (Han et al. 2016).

In each segment, cast-net sampling was carried out strategically based on initial checks for the feasibility of sampling different run, riffle, and pool habitats. Each replicate included the total occurrence data from all casts (10-26) conducted over approximately 120 min at each river segment (Figure S.2.1). Our overall cast-net effort captured 79 fish species, which represented nearly 75% of the total pool (i.e., 105 known species) from the study area (Rema Devi et al. 2013), suggesting that the overall sampling effort was sufficient. However, the number of casts or throws varied among subbasins: Bhadra (n = 40), Tunga (n = 53), Malaprabha (n = 15), and Mhadei (n = 11)rivers. Sampling was continued until saturation was achieved with respect to species accumulation with increasing cast-net effort (based on Abraham and Kelkar 2012). During the dry season our sampling effort was the most concentrated. Species richness was similar across

seasons, so we pooled our seasonal species richness data. Data on fish species richness varied over the 3 years of field data collection (Figure S.2.2). Across sampling periods, 40 species were sampled in 2011, 44 species were sampled in 2012, and 48 species were sampled in 2013–2014 (Figure S.2.3).

At each river segment, fish were caught, identified, measured (TL, cm), and released alive back into the river. Standard field guides (Daniels 2002; Jayaram 2010) were used for species-level identification, which was confirmed with the latest taxonomic updates (Fricke et al. 2020). Any evidence of disease or deformity in the sampled fish species was recorded. Environmental variables, such as river depth, width, substrate type, and canopy cover, as well as water chemistry variables, such as temperature, dissolved oxygen concentration (DO), calcium hardness, total dissolved solids (TDS), alkalinity, inorganic nitrates, and inorganic phosphates, were measured at all segments (Table S.1.2). For all segments, we recorded the presence or absence of water abstraction activity (e.g., pumping), pollution point sources, and other human activities causing disturbance to fish habitats (e.g., substrate mining). The richness of each water column position-based guild (SD, MCD, and BD) was defined as the response variable for further analyses.

Guild-Based Classification of Fish Species

We grouped all sampled fish species according to six classification schemes (see analysis methods and Table 1) based on field surveys and an intensive review of published (journal articles and field guides) and unpublished (reports and monographs) literature. Fish species were classified based on depth or water column use as follows: surface dwellers, mid-column dwellers, or bottom dwellers (Lowe-McConnell 1975, 1987; Arunachalam 2000; Bhat 2002). Fishes' feeding preferences were categorized as phytophagous (algivore, herbivore, and detritivore), heterotrophic (insectivore and carnivore), or omnivorous (Arunachalam 2000; Bhat 2002; Weliange and Amarsinghe 2007; Johnson and Arunachalam 2012; Froese and Pauly 2016). The flow responses of fish species were classified as eurytopic, limnophilic, or rheophilic (Aarts and Nienhuis 2003; Chakrabarty and Homechaudhuri 2013). Reproductive strategies were lithopelagophilic, lithophilic, pelagophilic, phytolithophilic, phytophilic, or psammophilic. Life history strategies were assigned as equilibrium, opportunistic, periodic/seasonal, or intermediate (Table S.3; Welcomme 1985; Bhat 2002; Welcomme et al. 2006; Winemiller et al. 2008; Das et al. 2013; Froese and Pauly 2016). Fish species were also classified based on endemicity to the WG (Daniels 2002; Dahanukar and Raghavan 2013). While compiling these data, we realized that there was a lack of species-specific information from the WG region. Due to the lack of information, we therefore assumed that in some cases, certain congeneric

species shared similarities in habitat preferences and feeding traits, but not with respect to reproductive guild (Bhat 2002; Johnson and Arunachalam 2012). Therefore, we used a combination of available literature and reports on life history traits of some fish species and our own observations to assign guild classification to congeneric species for which information was not available (Welcomme 1985; Bhat 2002; Winemiller et al. 2008; Das et al. 2013; Atkore 2017). This led to redundancy in our classification, as one type of guild classification would be correlated strongly with other types. To address this problem, we conducted multivariate analyses to select which guild classification scheme was the most representative and optimal for broadly describing fish life history trait variation (see below).

Data Analysis

Selection of representative fish guilds.— To choose a representative guild classification for further analyses, we used ordination analyses to identify how species with similar guild classifications clustered together. We used nonmetric multidimensional scaling (NMDS), an ordination method that calculates dissimilarities from fish species occurrence data collected across sites or other categories in which species may or may not occur. Based on calculated dissimilarity values, groups (typically sites) with similar assemblages cluster closer to each other than those with relatively dissimilar assemblages (Borcard et al. 2011). Here, we used a traitby-species (or guild) analogy of conventional "site-by-species" ordination methods. A presence-absence matrix was prepared for all species (in columns) and all guild classifications or traits (in rows) to run the NMDS analysis until it attained a stable configuration (Borcard et al. 2011). The guild-based analysis also helped to overcome biases resulting from unknown heterogeneity in taxonomic resolution or systematic biogeographic variations in fish species richness across RSBs and NRSBs. The most stable NMDS configuration was identified to select the best representative guild classification (see Results).

Variation in fish species composition across regulated and nonregulated subbasins.- Nonmetric multidimensional scaling was used to check whether species composition differed across river segments (sites) in the four subbasins. The NMDS ordination was unconstrained by environmental variables and driven only by species composition (Rowe 2007). All of the scaled water chemistry variables, such as total alkalinity (TA), electrical conductivity (EC), calcium hardness, free CO₂, and inorganic nitrates, were subsequently fitted on the NMDS ordination axes to examine which variables were correlated with dissimilarities in fish community composition using the Bray-Curtis measure of dissimilarity (Borcard et al. 2011). Analysis of similarity (ANOSIM; Clarke 1993) was performed to check whether the species composition differed between RSBs and NRSBs. These analyses were conducted using

[ABLE 1. Systematic list of fish (revised as per Fricke et al. 2020), with multiple guild definitions of fish species sampled across regulated subbasins ($ML = Malaprabha$ River; $MH = Malaprabha$ River; MH and non-regulated subbasins ($TN = Tunga$ River; $BH = Bhadra$ River) in the Western Ghats study area. Asterisks indicate species that are endemic to the Western Ghats egion. Water column position was the selected representative guild classification ($SD = surface$ dwelling; $MCD = mid-column$ dwelling; $BD = bottom$ dwelling).	Basis of guild definition	Water column Eeeding Elow I ife history Benroductive
TABLE 1. Systematic list of fish (revised as per Fricke et al. 2020), with m Mhadei River) and nonregulated subbasins (TN = Tunga River; BH = Bhadd region. Water column position was the selected representative guild classification		

			Ba	Basis of guild definition	nition	
Order, family, and species	Subbasin(s)	Water column position	Feeding preferences	Flow response	Life history cues	Reproductive strategy
Cyprinodontiformes Aplocheilidae Striped Panchax Aplocheilus lineatus	TN, ML	SD	Heterotrophic	Rheophilic	Opportunistic	Lithophilic
Beloniformes Belonidae Freshwater Garfish Xenentodon cancila Cypriniformes	BH, TN	SD	Heterotrophic	Rheophilic	Intermediate	Phytophilic
Bantoridae Slender Stone Loach	BH, TN	BD	Phytophagous	Rheophilic	Periodic	Lithophilic
Bantora mysorensus" Western Ghat Loach Bhavania australis*	BH, TN	BD	Omnivorous	Rheophilic	Periodic	Psammophilic
Mesonoemacheilus sp. 1 Zodiac Loach	TN BH, TN	BD BD	Phytophagous Phytophagous	R heophilic R heophilic	Periodic Periodic	L ithophilic Phytophilic
Mesonoemachenus trianguarts* Mongoose Loach	ML	BD	Omnivorous	Rheophilic	Periodic	Lithophilic
Nemacnuconnys rueppeur	ML, MH	BD	Phytophagous	Rheophilic	Periodic	Lithophilic
Lepuucepnunchinys mermuns Maharashtra Zipper Loach Paracanthocobitis mooreh*	TN, ML	BD	Heterotrophic	Rheophilic	Periodic	Lithophilic
Schistura denisoni Schistura semiarmata* Botiidae	TN, ML, MH TN	BD BD	Omnivorous Phytophagous	R heophilic R heophilic	Periodic Periodic	Lithophilic Lithophilic
Zebra Loach Botia striata	BH, TN	BD	Omnivorous	Rheophilic	Periodic	Psammophilic
Cyprinidae Malabar Baril <i>Barilius bakeri</i> *	BH, TN	SD	Omnivorous	Rheophilic	Periodic	Lithopelagophilic

WATER CHEMISTRY EFFECTS ON GUILD SPECIES RICHNESS

			Ba	Basis of guild definition	nition	
Order, family, and species	Subbasin(s)	Water column position	Feeding preferences	Flow response	Life history cues	Reproductive strategy
Barna Baril Ravilius havaa	ΛL	SD	Omnivorous	Rheophilic	Periodic	Lithopelagophilic
Jerdon's Baril	BH, TN	SD	Omnivorous	Rheophilic	Periodic	Lithopelagophilic
barutus canarensis ⁻ Indian Hill Trout Rarilius bendelisis	BH, TN	SD	Omnivorous	Rheophilic	Periodic	Lithopelagophilic
Barilius sp. 1 Wayanad Mahseer	TN BH, TN	SD MCD	Omnivorous Omnivorous	R heophilic R heophilic	Periodic Periodic	Lithopelagophilic Psammophilic
Neolissochilus wynaadensis* Deccan White Carp	ML	MCD	Omnivorous	Rheophilic	Periodic	Lithophilic
Cirrhinus Juungee Cirrhinus sp. 1 Silver Hatchet Chela	ML	MCD MCD	Omnivorous Omnivorous	Rheophilic Rheophilic	Periodic Periodic	Lithophilic Phytolithophilic
Chela cachius Malabar Danio	BH, TN, ML, MH	MCD	Heterotrophic	Rheophilic	Opportunistic	Phytolithophilic
Devario matabaricus Arulius Barb	BH, TN	MCD	Omnivorous	Rheophilic	Intermediate	Phytophilic
Dawkinsia aruluus* Blackspot Barb	НМ	MCD	Omnivorous	Rheophilic	Intermediate	Phytophilic
Dawkinsia filamentosa* Tunga Garra	BH, TN, ML, MH	BD	Phytophagous	Rheophilic	Opportunistic	Lithopelagophilic
Garra provrata Mullya Garra	BH, TN, ML, MH	BD	Phytophagous	Rheophilic	Opportunistic	Lithopelagophilic
Garra munya Niligiri Garra	BH, ML, MH	BD	Phytophagous	Rheophilic	Opportunistic	Lithopelagophilic
Garra stenornynonus Curmuca Barb	BH, TN, ML	BD	Omnivorous	Rheophilic	Periodic	Phytophilic
nypsetovarous curnuca" Krishna Carp 11 Achooris	TN, ML	BD	Phytophagous	Rheophilic	Periodic	Lithophilic
n. aoosona Nilgiri Barb H dahias	ML	BD	Omnivorous	Rheophilic	Periodic	Lithophilic
Jerdon's Carp H. jerdoni*	BH, TN	MCD	Phytophagous	Rheophilic	Periodic	Lithophilic

ATKORE ET AL.

TABLE 1. Continued.

ued.	
ntinı	
G	
1.	
TABLE	

			Ba	Basis of guild definition	lition	
Order, family, and species	Subbasin(s)	Water column position	Feeding preferences	Flow response	Life history cues	Reproductive strategy
Red Canarese Barb H thomasei*	BH, TN	MCD	Phytophagous	Rheophilic	Periodic	Lithophilic
Fringed-lipped Peninsula Carp Labeo fimbriatus	ML	BD	Phytophagous	Limnophilic	Periodic	Lithophilic
Bombay Labeo	ML	BD	Phytophagous	Limnophilic	Periodic	Lithophilic
Labeo sp. 1	NT	BD	Phytophagous	Limnophilic	Periodic	Lithophilic
Cosuatis Barb Oreichthys cosuatis	ML	MCD	Heterotrophic	Rheophilic	Periodic	Phytophilic
Nash's Barb	BH, TN, ML	MCD	Omnivorous	Rheophilic	Periodic	Lithophilic
Osteochulchthys hashu [*] Dathia en nov *	MT	U.J.	Heterotrophic	R hearhilia	Intermediate	Dhutomhilio
Narayan Barb	TN, ML, MH	MCD	Heterotrophic	Rheophilic	Intermediate	Phytophilic
Pethia setnai [*]						
Pethia striata* Ticto Barh	TN MI	BD	Phytophagous Omnivorous	Rheophilic Furvtonic	Periodic Periodic	Phytophilic Phytophilic
Pethia ticto				and on function		
Scarlet-banded Barb	ML, MH	MCD	Heterotrophic	Rheophilic	Intermediate	Phytophilic
Puntius amphibius	MT		anoronium	Dhamhilin	Intermediate	Dhytombilio
Chola Baro Puntius chola	ML	MCD	OIIIIIVOLOUS	Rueopunic	Intermediate	rnytopmuc
Long-snouted Barb	ML	MCD	Phytophagous	Rheophilic	Intermediate	Phytophilic
I untua uoraana Indian Maharaja Barb	BH, TN, ML	MCD	Omnivorous	Rheophilic	Intermediate	Phytophilic
Funtus sanyaartensis* Pool Barb	ML	MCD	Heterotrophic	Eurytopic	Periodic	Phytophilic
Puntius sophore			4	•		4
Slender Rasbora Rashora daniconius	BH, TN, ML, MH	MCD	Heterotrophic	Eurytopic	Opportunistic	Phytophilic
Rasbora labiosa* Vatani Rohtee	ML, MH TN	MCD	Omnivorous Phytophagous	Eurytopic Rheophilic	Opportunistic Periodic	Phytophilic Phytophilic
Rohtee ogilbii*			0			J /
Large Razorbelly Minnow Salmostoma bacaila	ML, MH	SD	Omnivorous	Limnophilic	Periodic	Phytophilic

WATER CHEMISTRY EFFECTS ON GUILD SPECIES RICHNESS

9

			Ba	Basis of guild definition	nition	
Order, family, and species	Subbasin(s)	Water column position	Feeding preferences	Flow response	Life history cues	Reproductive strategy
Boopis Razorbelly Minnow Salmostoma boopis	BH, TN, ML, MH	SD	Heterotrophic	Limnophilic	Periodic	Phytophilic
Novacula Razorbelly Minnow Salmostoma novacula*	ML	SD	Heterotrophic	Limnophilic	Periodic	Phytophilic
Nukta Schismatorhynchus nukta	ML	BD	Phytophagous	Rheophilic	Periodic	Lithophilic
Olive Barb Systomus sarana	ML	MCD	Phytophagous	Limnophilic	Intermediate	Phytophilic
Systomus subnasutus	ML	MCD	Phytophagous	Limnophilic	Intermediate	Phytophilic
Deccan Mahseer	BH, TN, ML, MH	MCD	Omnivorous	Rheophilic	Periodic	Lithophilic
Mastacembeliformes						
Zig-zag Eel	BH, TN	BD	Heterotrophic	Rheophilic	Equilibrium	Phytophilic
Mastacembelus armatus	`		4	4	4	-
Osteoglossiformes						
Nouptertuae Bronze Featherhack	TN	BD	Omnivorous	R heophilic	Intermediate	Lithophilic
Notopterus notopterus						
Perciformes						
Ambassidae			;		;	
Indian Glassy Fish Parambassis ranoa	TN, ML	MCD	Heterotrophic	Eurytopic	Intermediate	Phytophilic
Western Ghat Glassy Perchlet	IN	MCD	Heterotrophic	Eurytopic	Intermediate	Phytophilic
Parambassis thomassi*			4	•		4
Elongate Glass-perchlet	TN	MCD	Heterotrophic	Eurytopic	Intermediate	Pelagophilic
<i>Chanaa nama</i> Channidae						
Dwarf Snakehead	ML	BD	Heterotrophic	Eurytopic	Equilibrium	Pelagophilic
Channa gachua						
Malabar Snakehead	ML	BD	Heterotrophic	Eurytopic	Equilibrium	Pelagophilic
Spotted Snakehead	ML	BD	Heterotrophic	Eurytopic	Equilibrium	Pelagophilic
Channa punctata Striped Snakehead Channa striata	BH, TN, ML, MH	BD	Heterotrophic	Eurytopic	Equilibrium	Pelagophilic

10

TABLE 1. Continued.

Continued.	
Ξ.	
TABLE	

			Ba	Basis of guild definition	nition	
Order, family, and species	Subbasin(s)	Water column position	Feeding preferences	Flow response	Life history cues	Reproductive strategy
Cichlidae Green Chromide Etroplus suratensis Gobiidae	ML	BD	Omnivorous	Eurytopic	Equilibrium	Lithophilic
Tank Goby Glossogobius giuris giuris Sisoridae	ML	BD	Heterotrophic	Eurytopic	Opportunistic	Lithophilic
Lonah Catfish Glvptothorax lonah	NL	BD	Heterotrophic	Rheophilic	Periodic	Lithophilic
<i>Glyptothorax</i> sp. 1 <i>Glyptothorax</i> sp. 2 Siluriformes Baoridae	BH ML	BD BD	Heterotrophic Heterotrophic	R heophilic R heophilic	Periodic Periodic	Lithophilic Lithophilic
Sharavati Batasio Batasio sharavatiensis*	BH, TN	BD	Heterotrophic	Eurytopic	Periodic	Phytophilic
Day's Mystus Mystus bleekeri	ML	BD	Heterotrophic	Eurytopic	Equilibrium	Phytophilic
Gnagetic Mystus Mystus cavasius	ML	BD	Heterotrophic	Rheophilic	Periodic	Phytophilic
Long Whiskers Catfish Mystus gulio	TN, ML	BD	Heterotrophic	Rheophilic	Periodic	Phytophilic
Keletius Mystus <i>Mystus keletius</i> Clariidae	ML	BD	Heterotrophic	Rheophilic	Periodic	Phytophilic
Valenciennes Clariid <i>Clarias dussumieri</i> Siluridae	ML	BD	Omnivorous	Eurytopic	Opportunistic	Phytophilic
Butter Catfish Omvok himaculatus	ML	BD	Heterotrophic	Eurytopic	Periodic	Polyphilic
Goan Catfish Ompok malabaricus* Ailiidae	NT	BD	Heterotrophic	Eurytopic	Periodic	Polyphilic
Goongwaree Vacha Eutropiichthys goongwaree	ML	BD	Heterotrophic	Rheophilic	Periodic	Phytophilic

WATER CHEMISTRY EFFECTS ON GUILD SPECIES RICHNESS

11

the metaMDS and envfit routines of the "vegan" package in R version 3.2.1 (R Development Core Team 2015).

Effects of environmental variables on guild-wise fish species richness.— To test our hypothesis on the effects of flow regulation and anthropogenic disturbance (including water extraction) on environmental variables, we checked for statistically significant differences between values of environmental and water chemistry variables across (1) RSBs and NRSBs and (2) across river segments with and without local water withdrawals and pollution (presence of vehicle oil, agricultural runoff sources, and town sewage outlets) in each of the subbasins. In terms of basinlevel hydrological regulation due to barriers, the Malaprabha River subbasin (744 km²) had 10 barriers and the Mhadei River subbasin (426 km²) had 1 barrier (the interbasin link described earlier). Local water withdrawals and pollution were also higher in RSBs but were not absent from the NRSBs. Local threats mainly included dewatering for agricultural purposes to meet the domestic water demands of townships. In some places, fish harvesting by destructive fishing methods was observed.

Principal components analysis (PCA) was used to decompose multiple correlated environmental variables measured in the study to a set of orthogonal and uncorrelated axes referred to as principal components (PCs). The PCA helped in identifying correlated variables and in selecting variables for further regression analyses. Log-linear regression models were used to explore the influences of normalized environmental and water chemistry variables on the log-transformed values of guild-wise fish species richness separately for each subbasin. Data were analyzed independently for each subbasin to account for potential variation in fish species detectability (which could not be estimated in this study) and any other sampling effects. We tested the effects of local water removals and the presence of local pollution sources on segment-wise fish guild richness in each subbasin. We also used mixed-effects regression models with "subbasins" as random effect variables; however, we found that those models provided estimates with inconsequential random effects and hence they were not used. Variables with similar positive or negative effects on fish guild richness across subbasins were later identified from model summaries. The model equation used was

$$Y = AX + C + \varepsilon$$

where Y is guild type; A is the slope for covariates X, which are environmental or water chemistry variables; C is the model intercept; and ε is the normal error term.

Measures of model fit (multiple R^2 and adjusted R^2) and Akaike's information criterion (AIC) were used to evaluate and compare between log-linear models. This was done for two reasons. First, the actual fit of the model was important for understanding the model's ability to explain the variation in the response (guild richness). Second, AIC uses the model likelihood for calculating fit but provides only a relative measure of fit—that is, with respect to the other models' fit and complexity. Thus, AIC could risk selection of a "best model" with respect to other poorly fitting or limited candidate models for a particular data set. Models with the highest fit and lowest AIC scores were chosen as the best models. All analyses were performed in R (R Development Core Team 2015).

RESULTS

Fish Species Richness in Different Guilds

In total, 12,840 individuals comprising 79 fish species belonging to 7 orders and 17 families were sampled in the four subbasins across the wet season (June 2011; June 2012; June, November, and December 2013; and January 2014) and dry season (April 2011, March 2012, May 2013, and May 2014). Cypriniformes was the most dominant order, with 54 species (28 species of these were endemic to the WG region) and 94.3% of the collected individuals. The most consistent and representative guild classification among the different classifications was the one based on fish position in the water column (Figure 2). Bottom-dwelling fishes consisted of 5 orders, 14 families, and 42 species; MCD fishes belonged to 2 orders, 2 families, and 26 species; and SD fishes comprised 3 orders, 3 families, and 11 species (Table 1 contains details of traits associated with BD, MCD, and SD fishes).

Fish Species Composition across Regulated and Nonregulated Subbasins

Fish species composition clearly differed across RSBs and NRSBs (Figure 3). The RSBs (Malaprabha and Mhadei rivers) also differed from each other in species composition. Exploratory analyses indicated that 39.2% (31 of 79 species) were WG endemic species. About 48.4% (15 of 31) of the WG endemic species were restricted to the NRSBs (Tunga and Bhadra rivers), while 25.8% (8 of 31) were found only in the RSBs, and 22.6% (7 of 31) were common to both RSBs and NRSBs. Nonregulated basins (Tunga and Bhadra rivers) and regulated basins (Malaprabha and Mhadei rivers) differed in species composition (ANOSIM: R = 39.83, P =0.001). The two RSBs also clearly differed from each other. We observed that TA, calcium hardness, EC, free CO₂, and inorganic nitrates were correlated with dissimilarities in fish species composition, whereas water temperature (WT) and pH were not significantly correlated with dissimilarities in community composition. This indicated that differences in water chemistry would best explain differences in fish species composition between RSBs and NRSBs. The SD guild species richness was found to be higher in NRSBs than in RSBs, whereas MCD species richness and BD species richness were higher in RSBs than in NRSBs (Table 2).

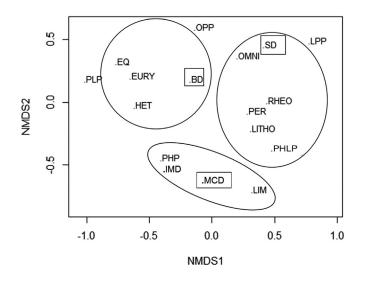


FIGURE 2. Trait-by-species nonmetric multidimensional scaling (NMDS) ordination axes and plot, with three clusters showing correlated guild classifications for fish species across the four subbasins. We chose three guilds based on the position of fishes in water column as the most stable and representative classification (water column position: SD = surface dwelling, MCD = mid-column dwelling, BD = bottom dwelling; life history: EQ = equilibrium, OPP = opportunistic, PER = periodic, IMD = intermediate; flow response: EURY = eurytopic, LIM = limnophilic, RHEO = rheophilic; reproductive strategy: PLP = polyphilic, LITHO = lithophilic, PHP = phytophilic, PHLP = phytophilic, LPP = lithopelagophilic).

Ecological Variable Selection for Further Modeling

The PCA results showed that the first three PCs accounted for 83.0% of the total variation in environmental covariates. Canopy cover was correlated with PC1, and water chemistry variables were correlated with PC2. Canopy cover was correlated with WT, so we used WT for our regression analyses. We also specifically tested for the effects of TA, TDS, DO, EC, and pH on guild-wise fish species richness. Substrate characteristics and free CO_2 were correlated with PC3 based on the loadings on PC axes. We also analyzed the effects of substrate composition on fish species richness (Figure S.3).

Differences in Environmental Variables in Relation to River Regulation and Disturbance

Water temperature was significantly higher in the RSBs than in the NRSBs (Tables 3 and S.4; Figure 4). Calcium hardness and inorganic nitrates were higher in RSBs, indicating poorer water quality. Total dissolved solids also showed a similar pattern, but DO did not differ significantly between the RSBs and NRSBs (Table 3; Figure 4). However, we did not detect significant differences in water chemistry variables in river segments with and without local water withdrawals when compared within RSBs and within NRSBs (Table 4). Within NRSBs, DO was lower in segments with the presence of local pollution sources than in

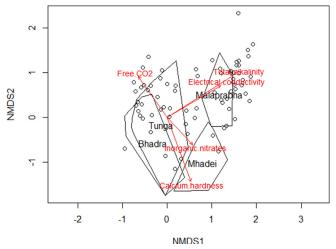


FIGURE 3. Nonmetric multidimensional scaling (NMDS) ordination plot, showing dissimilarity in fish species composition across the four subbasins (open circles indicate species). Nonregulated subbasins (Bhadra and Tunga rivers) and regulated subbasins (Malaprabha and Mhadei rivers) differed distinctly in species composition. The two regulated subbasins also clearly differed from each other. Water chemistry variables fitted to the NMDS axes are also shown in the ordination space.

TABLE 2. Differences in guild-wise fish species richness (mean, with range in parentheses) across two regulated river subbasins (RSBs) and two nonregulated river subbasins (NRSBs) in the Western Ghats region (SD = surface-dwelling; MCD = mid-column-dwelling; BD = bottom-dwelling). Statistical significance of differences was assessed with a Welch *t*-test (with unequal variance for groups; $\alpha = 0.05$; *** $P \le 0.001$).

	Fish s	pecies richnes	SS	Wel	ch <i>t</i> -test
Guild	NRSBs	RSBs	df	t	Р
SD fishes	3.00 (0-7)	2.19 (0-4)	52.41	3.43	0.001***
MCD fishes	2.79 (0-6)	5.38 (0-11)	27.38	-3.39	0.001***
BD fishes	2.42 (0-8)	6.00 (0-16)	27.00	-3.98	0.0004***

segments without (Table 5). Within RSBs, water chemistry did not differ between segments with and without local pollution sources (Table 5); the exception was the concentration of inorganic nitrates, which was higher in segments with local pollution than in those without (Tables 5 and 6).

Effects of Water Chemistry and Other Variables on Guild-wise Fish Species Richness

Overall, WT, TDS, and TA emerged as the most consistent predictors affecting fish species richness of all guilds. The effect of WT on species richness of the guilds in all basins was positive except in the west-flowing and regulated Mhadei River (where WT had a negative effect on SD fishes). The SD and MCD species richness in both

TABLE 3. Differences in water chemistry variables (mean, with range in parentheses) between regulated river subbasins (RSBs) and nonregulated river subbasins (NRSBs) in the Western Ghats region. Temperature was higher and water quality was generally poorer (as seen in higher levels of total dissolved solids [TDS], calcium hardness, inorganic nitrates, and total alkalinity) in RSBs as compared to NRSBs (DO = dissolved oxygen concentration). Statistical significance of differences was assessed with a Welch *t*-test (with unequal variance for groups; $\alpha = 0.05$; ** $P \le 0.01$, *** $P \le 0.001$).

				Welch <i>t</i> -1	test
Variable	NRSBs	RSBs	df	t	Р
Water temperature (°C)	20.86 (16-27)	24.76 (20.00-29.88)	45.2	-8.25	< 0.001***
TDS (mg/L)	0.011 (0.00-0.035)	0.052 (0.01-0.12)	25.27	-6.15	< 0.001***
Calcium hardness (mg/L)	7.93 (3.69-56.11)	110.69 (11.22–347.89)	21.16	-4.41	0.0002***
DO (mg/L)	7.80 (6.17-9.14)	8.35 (4.50–11.13)	27.77	-1.28	0.21
Inorganic nitrates (mg/L)	0.17 (0.01-0.43)	0.38 (0.075-1.450)	23.09	-3.13	0.0046**
Total alkalinity (mg/L)	24.42 (11–44)	58.45 (30.00-98.50)	23.43	-8.62	0.000***

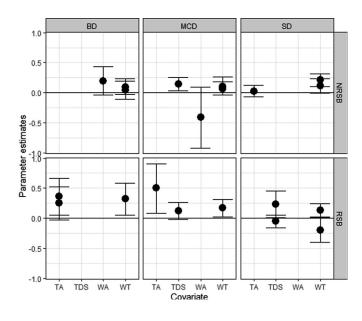


FIGURE 4. Parameter estimates for species richness of fish guilds (BD = bottom dwelling; MCD = mid-column dwelling; SD = surface dwelling) in regulated subbasins (RSB) and nonregulated subbasins (NRSB) in the central Western Ghats region. Effect sizes are shown for total alkalinity (TA), total dissolved solids (TDS), water abstraction/removal (WA), and water temperature (WT). Species richness of SD fish was negatively affected by WT only in the Mhadei River subbasin (RSB) and by TA in the Tunga River subbasin (NRSB). Mid-column-dwelling fishes were less diverse in segments with WA in the Tunga River subbasin. Effects of TDS and WT were otherwise generally positive for all guilds. In RSBs, MCD and BD fish species richness was higher when TA was higher.

RSBs and NRSBs was positively related to TDS (Tables 6 and S.4). Additionally, SD species richness was negatively correlated with TDS in the Malaprabha River subbasin and positively correlated with TA in the nonregulated Tunga River subbasin. The MCD and BD guild richness had a positive correlation with TA in the RSBs (Figure 4). The MCD species richness was negatively correlated with effects of local water withdrawals in the Bhadra River subbasin (Table 6). Among RSBs, the effects of TDS were stronger and positive for the SD guild in both subbasins, but negative in the Malaprabha River subbasin. Similarly, the effects of TA were stronger and positive for MCD and BD guilds in RSBs. The effects of WT on fish guild richness were strongest in the Malaprabha River basin (Tables 6 and S.4). This was perhaps attributable to the Malaprabha River having a greater density of impoundments and local disturbances than the Mhadei River.

DISCUSSION

Our major finding was that fish responses to river flow regulation were related to water temperature and altered water chemistry (especially TDS and alkalinity) between RSBs and NRSBs. Fish responses to water chemistry are complex and driven by multiscale processes, including direct local disturbances and the indirect effects of regulation. We discuss the relevance of our findings for river flow management and fish conservation in human-modified tropical catchments of the WG, which are undergoing rapid land cover changes, water infrastructure development, and further flow regulation.

Differences in Fish Community Composition across Subbasins

Despite interbasin differences in catchment characteristics (basin area, flow regime, and disturbances), we found distinct differences in fish guild richness, species composition, and endemic species richness across regulated and nonregulated subbasins in the WG of India. Water chemistry differences between RSBs and NRSBs were significantly greater than those within individual subbasins, which had river segments with and without local water removals and pollution. The RSBs had higher concentrations of inorganic nitrates and calcium hardness than the NRSBs. Fish community composition also differed between the two regulated subbasins, the Malaprabha and Mhadei rivers. The effects of WT, alkalinity, and TDS on TABLE 4. Differences in water chemistry (mean, with range in parentheses) of river segments with (present) and without (absent) local water removal within regulated river subbasins (RSBs) and nonregulated river subbasins (NRSBs) in the Western Ghats region (TDS = total dissolved solids; DO = dissolved oxygen concentration). No significant differences were found within both RSBs and NRSBs. Statistical significance of differences was assessed with a Welch *t*-test (with unequal variance for groups; $\alpha = 0.05$). D C D NID CD

			SOCAN						RSBs			
					Wel	Welch t-test	t			M	Welch t-test	st
Variable	Remov	Removal absent	Removal present	sent	df	t	Ρ	Removal absent	Removal present	df	t	Р
Water temperature (°C) TDS (mg/L)	7	1.04 (16–27) 0.01 (0.00–0.03)	20.55 (17.0–23.5) 0.01 (0.01–0.02)		84.60 79.50	$1.08 \\ 1.67$	0.28 0.09	25.00 (21.5–26.7) 0.05 (0.01–0.12)	24.48 (20.00–29.88) 0.05 (0.01–0.12)) 18.13 23.97	$0.63 \\ 0.06$	$0.53 \\ 0.94$
Calcium hardness (mg/L)		8.90 (3.69–56.11)	6.28 (5.29–8.66)		21.58	1.11	0.27	137.73 (11.22–347.89)			1.34	
DO (mg/L)		7.86 (6.17–9.14)	7.60 (6.90–8.94)			0.61	0.55	8.29 (4.55–11.13)	8.42 (6.01–10.16)	16.60	-1.75	
Inorganic nitrates (mg/L)		.01 - 0.26)	0.21 (0.12-0.43)	.43)	13	-1.61	0.13	0.36(0.07 - 0.74)	0.40(0.07 - 1.45)	13.07	-0.23	0.81
Total alkalinity (mg/L)		1–44)	25.84 (18–32		33 -	-1.36	0.18	58.87 (30.00–98.50)	57.95 (40–90)	19.80	0.12	0.90
Total alkalinity (n		1-44)	25.84 (18–32)			-1.36	0.18	58.87 (30.00–98.50)	57.95 (40–90)	19.80	0.12	0.90
TABLE 5. Differences	in water chemistry (r	mean, with ra	nge in parenthese	s) of rive	er segmer	ts with	(present)) and without (absent) loc:	TABLE 5. Differences in water chemistry (mean, with range in parentheses) of river segments with (present) and without (absent) local pollution within regulated river subbasins (RSBs)	d river sub	basins (R	SBs)
and nonregulated river subbasin NRSBs, no significant difference: for groups; $\alpha = 0.05$; ** $P \le 0.01$).	subbasins (NRSBs) differences were found $P \leq 0.01$).	in the Wester d between the	n Ghats region (regulated and no	(TDS = to onregulat	otal dissc ed basins	olved sol s. Statisti	ids; DO ical signi	= dissolved oxygen conce ificance of differences was	and nonregulated river subbasins (NRSBs) in the Western Ghats region (TDS = total dissolved solids, DO = dissolved oxygen concentration). Apart from differences in DO (mg/L) in NRSBs, no significant differences were found between the regulated and nonregulated basins. Statistical significance of differences was assessed with a Welch <i>t</i> -test (with unequal variance for groups, $\alpha = 0.05$; *** $P \leq 0.01$).	st (with un	DO (mg/l equal vari	ance
			NRSBs						RSBs			
				M	Welch t-test	test	 			M	Welch t-test	st
Variable	Pollution absent		Pollution present	df	t	Р	I	Pollution absent	Pollution present	df	t	P
Water	20.83 (16–27)	21.12	21.12 (16.0–23.5)	9.82	-0.35	0.72	Ď	24.51 (20.00-26.70)	25.10 (22.00–29.88)	20.86	-0.72	0.47
temperature (°C)	~							~	~			
TDS (mg/L)	$0.01 \ (0.00-0.03)$			12.03	0.33	0.74	-	0.05 (0.02–0.12)	$0.04\ (0.01-0.10)$	21.40	0.52	0.60
Calcium	6.51 (3.69–17.50)		14.80 (4.81–56.11)	5.03	-1.00	0.36	10	109.60 (11.22-347.89)	112.26 (13.47-338.28)	16.91	-0.05	0.95
hardness (mg/L)												
DO (mg/L)	8.03 (6.26–9.14)		6.77 (6.17–7.31)	8.33	4.02	0.003^{**}		8.34 (4.55–11.13)	8.38 (6.21–9.18)	16.84	-0.06	0.95
Inorganic	0.18 (0.01–0.43)			23.70	1.37	0.18	-	0.27 ($0.07-0.68$)	0.53(0.24 - 1.45)	10.62	-1.90	0.08
nitrates (mg/L)												
Total	24.20 (11–32)	25.50	25.50 (19–44)	5.46	-0.32	0.75	S.	59.30 (30.00–98.50)	57.22 (40–87)	19.94	0.27	0.78

WATER CHEMISTRY EFFECTS ON GUILD SPECIES RICHNESS

15

alkalinity (mg/L)

ATKORE ET AL.

TABLE 6. Selected best linear regression models, showing effect sizes of environmental variables on guild-wise (SD = surface dwelling; MCD = midcolumn dwelling; BD = bottom dwelling) fish species richness for regulated river subbasins (RSBs) and nonregulated river subbasins (NRSBs) in the Western Ghats region (LCL = lower 95% confidence limit; UCL = upper 95% confidence limit; AIC = Akaike's information criterion; TDS = total dissolved solids; CH = calcium hardness; WT = water temperature; WA = water abstraction/removal; TA = total alkalinity). In the case of MCD species richness in NRSBs, no model was found to improve the fit over that of the null model. Statistical significance for parameter estimates is indicated ($\alpha = 0.10$ [90% CI]; * $P \le 0.10$, ** $P \le 0.05$, *** $P \le 0.01$, **** $P \le 0.001$).

Subbasin	Guild	Parameter estimate	Slope (SE)	LCL	UCL	Р	Multiple R^2	Adjusted R^2	Residual SE	AIC
Mhadei	SD	Intercept	1.06 (0.09)	0.85	1.28	< 0.001****	0.79	0.71	0.24	5.12
River		TDS	0.23 (0.09)	0.01	0.45	0.04**				
(RSB)		WT	-0.20 (0.09)	-0.40	0.01	0.066*				
		$TDS \times WT$	0.34 (0.16)	-0.04	0.72	0.076*				
	MCD	Intercept	0.84 (0.18)	0.40	1.26	< 0.001****	0.38	0.22	0.62	25.24
		TDS	0.22 (0.21)	-0.26	0.71	0.31				
		WT	-0.30 (0.21)	-0.78	0.18	0.19				
	BD	Intercept	1.18 (0.12)	0.89	1.46	< 0.001****	0.52	0.45	0.36	11.07
		TA	0.36 (0.13)	0.05	0.66	0.03**				
Malaprabha	SD	Intercept	1.22 (0.04)	1.11	1.32	< 0.001****	0.40	0.30	0.18	-3.21
River (RSB)		WT	0.13 (0.05)	0.02	0.24	0.01***				
		TDS	-0.05 (0.05)	-0.16	0.05	0.27				
	MCD	Intercept	2.15 (0.06)	2.01	2.28	< 0.001****	0.50	0.42	0.23	4.31
		WT	0.17 (0.07)	0.02	0.31	0.02**				
		TDS	0.12 (0.06)	-0.02	0.26	0.08*				
	BD	Intercept	2.14 (0.12)	1.88	2.41	< 0.001****	0.51	0.41	0.43	19.93
		WT	0.32 (0.12)	0.05	0.58	0.02**				
		TA	0.25 (0.13)	-0.03	0.52	0.08*				
Bhadra River	SD	Intercept	1.26 (0.05)	1.14	1.38	< 0.001****	0.08	0.06	0.37	38.11
(NRSB)		WT	0.11 (0.06)	-0.007	0.23	0.07*				
	MCD	Intercept	1.05 (0.07)	0.87	1.17	< 0.001****	0.11	0.07	0.48	59.22
		WT	0.10 (0.07)	-0.04	0.26	0.16				
		WA	-0.41 (0.25)	-0.92	0.09	0.10*				
	BD	Intercept	1.04 (0.07)	0.91	1.18	< 0.001****	0.05	0.02	0.41	47.98
		WT	0.09 (0.06)	-0.03	0.23	0.15				
Tunga River	SD	Intercept	1.37 (0.04)	1.28	1.47	< 0.001****	0.28	0.25	0.34	40.31
(NRSB)		WT	0.21 (0.06)	0.10	0.31	0.001****				
		TA	0.02 (0.04)	-0.07	0.12	0.65				
	MCD	Intercept	1.44 (0.05)	1.33	1.56	0.01***	0.22	0.17	0.38	53.07
		WT	0.06 (0.05)	-0.04	0.18	0.24				
		TDS	0.14 (0.05)	0.03	0.25	0.01***				
		$WT \times TDS$	-0.16 (0.08)	-0.32	-0.004	0.04**				
	BD	Intercept	1.04 (0.08)	0.86	1.22	< 0.001****	0.23	0.18	0.42	65.35
		WT	0.04 (0.06)	-0.11	0.19	0.59				
		WA	0.19 (0.11)	-0.04	0.43	0.10*				
		$WT \times WA$	0.27 (0.12)	0.02	0.52	0.03**				

fish guild richness differed between the two regulated rivers, potentially in relation to their different levels of regulation. Streambank erosion, agricultural runoff, sewage, and town pollution were higher in the Malaprabha River subbasin than in the Mhadei River subbasin. Differences in topography, rainfall–runoff relationships, and flow direction (e.g., westward flowing versus eastward flowing) could also explain some effects of environmental variables. Water temperature emerged as the most consistent predictor of species richness across SD, MCD, and BD fish guilds. In the regulated Mhadei River (the only westwardflowing river in our study), WTs were the highest and had a negative effect on the species richness of the SD guild. This was probably due to limited riparian cover (attributable to deforestation) and the shallower nature of streams in the Mhadei River basin headwaters.

Potential Drivers of Differential Responses of Fish Guilds

Surface-dwelling fishes are known to be sensitive to river regulation, as they depend on run–riffle habitats with high DO, a common feature of nonregulated, high-gradient streams (Johnson and Arunachalam 2010; Costa et al. 2013; Lujan and Conway 2015), such as the ones we sampled. Responses of SD fishes were different from those of MCD and BD fishes, which appeared more tolerant to the WT perturbations in RSBs. In fact, higher WTs in regulated rivers were perhaps more suitable for the BD and MCD guilds due to these fishes' preference for deep pools, which were abundant in regulated rivers. Subbasin-level differences in community composition can be explained mainly by the loss or replacement of SD species in regulated rivers relative to nonregulated rivers and the corresponding higher richness of MCD or BD species in regulated rivers.

Impacts of Altered Water Chemistry on Fish Guild Richness

Species richness of all fish guilds showed a positive correlation with the concentration of TDS in all subbasins. Mineral springs, wet and dry deposition of mineral salts (e.g., calcium, sodium, and sulfates), agricultural runoff, and point source/non-point-source wastewater discharges could be the potential sources of dissolved solids (Chapman 1996). This could be linked to higher inorganic productivity (for which TDS is considered a proxy) that might have supported a greater diversity of species. Other than WT and TDS, TA also had differing effects on the three fish guilds. Surface-dwelling fishes were negatively affected by TA, but the other two guilds seemed to tolerate higher levels of TA. Differences in alkalinity (or calcium hardness, as observed) were not only due to flow reduction after regulation. Local human disturbances, land use changes, and intensification of cropping, among other factors, also contributed, but their effects were weaker (Heller et al. 2012). Downstream of barriers, greater base flow contribution from groundwater sources to total streamflow could increase calcium hardness and lower the WT (Wurts and Robert 1992; Malkhede 2003; Central Ground Water Board 2007). Differences in water chemistry in segments with and without local withdrawals for irrigation were not significant within RSBs or within NRSBs. A limitation of our study was that we could not directly quantify the volume of local water removals, as these occur during the availability of power supply. In future studies, local water withdrawal rates should be estimated to assess their impacts on fish assemblages (Kanno and Vokoun 2010).

Using Position-Based Guilds to Represent Fish Tolerance of River Regulation

A small but significant methodological contribution of our study was in our choice of position-based fish guilds for analyses. This choice helped us to overcome

redundancies across multiple guild classifications but also retained correlations of position in the water column with other life history strategies (e.g., reproductive guilds). This classification could be used for qualitative assessments in future studies on river fishes. The use of discrete fish guilds did not allow us to interpret clear continua in life history strategies of fishes as have been shown in American rivers (Winemiller 1989; Winemiller and Rose 1992), yet our approach helped to detect broad differences. In RSBs, fishes with a periodic life history strategy (e.g., Barilius, Cirrhinus, Hypselobarbus, and Mystus spp.) were more common than species with an opportunistic strategy (e.g., Aplocheilus, Garra, and Rasbora spp.) or an equilibrium strategy (e.g., Channa and Etroplus spp.). Insectivorous fish species (Aplocheilus and Devario spp.) were more abundant in NRSBs, but omnivorous (Barilius spp.) and phytophagous (Hypselobarbus and Cirrhinus spp.) species dominated the community composition in RSBs. This might be due to reduced flow causing greater submerged macrophyte biomass. Future studies could explore whether this might lead to greater bottom-up controls and trophic simplification of regulated rivers.

Species richness of WG endemic fishes was higher in nonregulated rivers than in regulated rivers. Consistently poorer water quality in regulated rivers could explain why many sensitive endemic species (e.g., Neolissochilus, Rohtee, Barilius, and Tor spp.; cascade specialists: e.g., Balitora and Bhavania spp.; and some rare substrate-dwelling fishes: e.g., Batasio spp.) were not detected in RSBs. Other disturbances and increases in turbidity/siltation (e.g., road networks and canal construction) within RSB headwaters might have also negatively affected torrent fishes, such as Bhavania (Ganasan and Hughes 1998; Das and Samanta 2006), which were likely absent in the upper reaches of the Malaprabha River basin. Generalist MCD species, such as Slender Rasbora Rasbora daniconius. Deccan White Carp Cirrhinus fulungee, and Scarlet-banded Barb Puntius amphibius, were dominant in regulated rivers, and these taxa could also be considered as indicators of poor water quality. Additionally, fish with physical deformities (~50 individuals of Systomus, Puntius, and Cirrhinus spp.) were recorded only from RSBs (our field observations). Deformities in fish can occur from exposure to chemical pollutants or direct physical damage (e.g., due to entrainment in and injury during dam water releases; Chapman 1996; Daniels 2002; Cunningham et al. 2005; Sun et al. 2009), so this observation is of great significance.

Overall, our results followed previously reported impacts of flow regulation on fish species. From a conservation standpoint, our results suggest that maintenance of ecological flow regimes suited for endemic fish species and their habitats should be a higher priority for fish conservation in the WG than managing local disturbances. Recently, Grubh and Winemiller (2018) reasoned that the spatial variation in local fish assemblages within few wetlands in the southern WG was due to species-specific habitat selection; however, they found that hydrologic regulation greatly reduced the seasonal fish assemblages in the wetland complex of the southern WG. Abraham and Kelkar (2012) showed that endemic species received coverage within the protected area network in Kerala's WG as an indirect outcome of mid-elevation siting of protected areas upstream of dam–reservoir catchments. In comparison with their study, our study area had a greater coverage of protected areas (elevation > 500 m ASL). Nevertheless, the impacts of flow regulation and local disturbance could have strongly affected endemic fish species despite existing protection in RSBs.

In the WG, differences in fish community composition between nonregulated and regulated rivers have been documented earlier (Bhat 2002). Studies from different parts of the world have generally found that SD rheophilic fishes are less abundant in regulated rivers, whereas eurytopic fishes belonging to MCD and BD guilds might benefit from flow regulation (David 1956: Aarts and Nienhuis 2003: Das and Samanta 2006; De Leeuw et al. 2007; Chakrabarty and Homechaudhuri 2013; Macnaughton et al. 2016). Worldwide, multiple studies assessing the impacts of dams on riverine fish communities have shown that dams strongly affect native species by physically obstructing their seasonal spawning migrations (Jackson and Marmulla 2001; Larinier 2001; Hoeinghaus et al. 2009; Gopal 2013). Dewatering downstream of a small dam in Costa Rica affected the life history strategies of fishes, such as cichlids, with similarly complex reproductive requirements (Anderson et al. 2006). A study of the Colorado River found that regions with high densities of dams benefited invasive and exotic species with equilibrium life history strategies over native fish species with opportunistic/periodic breeding and growth patterns (Pool et al. 2010). Similarly, hydropeaking operations downstream of the Itutinga Dam led to the disappearance of insectivorous fish communities in the Grande River basin, Brazil (Gandini et al. 2014). In our study area, upstream migration of SD and MCD fishes, such as Deccan Mahseer Tor khudree, Jerdon's Carp Hypselobarbus jerdoni, and Deccan White Carp, and MCD to BD fishes, such as Pethia striata, Tunga Garra Garra bicornuta, and Slender Stone Loach Balitora mysorensis, is affected by existing river barriers, thereby hindering the completion of their reproductive cycle, and such effects need to be studied in detail.

Implications for River Restoration and Conservation

Our results emphasize that the monitoring of water chemistry in RSBs is an integral part of ecological flow regime management. Specifically, we show that river flow regulation might strongly affect water quality at the landscape scale (basin scale). In such cases, local impacts of degraded water quality or water withdrawals appear to be less significant than the effects of barrages, but this needs extended investigation from multiple subbasins. Our main finding has significant implications for the recovery of fish assemblages downstream of river barriers. Our earlier study in the Malaprabha River basin (Atkore et al. 2017) showed that fish species recovered as a function of distance from upstream hydrological barriers largely due to the contribution of undammed tributaries below the dam. Recovery should be monitored specifically for endemic fishes and sensitive SD fish species. Importantly, the study identified that RSBs exhibited altered thermal regimes and degraded water quality (e.g., higher calcium hardness, inorganic nitrates, etc.), which influenced fish composition. Therefore, if basin-scale flow management is planned, tracking the exact mechanisms by which flow reduction could influence water chemistry must be accomplished with hydrological and laboratory instrumentation. Our exploratory study might be useful to policymakers and conservationists who are interested in prioritizing the scale of interventions for river restoration and fish conservation efforts. Water chemistry criteria could also be linked to estimation of flow release thresholds from barrages (Macnaughton et al. 2016). Such criteria could be prioritized in decision-making processes to mitigate the impacts of dams on sensitive species. Prescribing near-natural hydrological regimes through controlled impoundment releases might also benefit from the simultaneous tracking of improvements in water chemistry along river reaches downstream.

Prioritizing basin-scale restoration over addressing local river segment-scale impacts (e.g., habitat fragmentation due to deforestation) in RSBs will also be vital for addressing the ecological outcomes of future threats, such as interbasin water transfers. A headwater link between the Malaprabha and Mhadei rivers has already destroyed important headwater habitats for fish. Our field observations suggest that canal constructions can cause a further reduction in water quality and can seriously affect freshwater fish and endemic species diversity. The WG region is showing a trend of rapid urbanization and human population pressures, which are likely to cause further river regulation in the near future (McDonald et al. 2011; Konar et al. 2013). The region is the second highest in dam densities in India, and more than 352 small to medium hydropower projects (<25 MW) are under consideration in the state of Karnataka alone (Dandekar 2012). According to recent policy studies, dams could further threaten river biodiversity in this area (Dandekar 2012; Jumani et al. 2018). Maintenance of ecological flow regimes in RSBs can improve water quality not only for fish fauna but also for local human users of water (Macnaughton et al. 2016).

In NRSBs, the priority will obviously need to be reducing local-scale impacts of degraded water quality (especially related to nitrates). In the Tunga River in particular, local human disturbances and polluting activities are of concern for fish conservation. Thus, across the study area, the priorities of intervention will require a shift from managing water removals in the Tunga River to the maintenance of ecological flows for improving water quality in the Mhadei River or to controlling local pollution and water removal while optimizing ecological flow needs downstream of river barriers in the Malaprabha River. In light of these recommendations, fish conservation efforts by governmental or nongovernmental institutions can be scaled according to the basin and relative impacts of flow regulation and local disturbances. Scale-dependent prioritization of interventions can guide adaptive conservation planning and policy in current and future scenarios of river water use conflicts in the WG region.

ACKNOWLEDGMENTS

This study was performed in partial fulfilment of the PhD degree requirements by V.A. under the supervision of Jagdish Krishnaswamy, Manipal Academy of Higher Education, Karnataka, India. We thank the Karnataka Forest Department (Letter D/WL/CR-148/2012-13, C1[D]/ WL/CR/2011-12; Letter D/WL/CR-148/2012-13) and the Goa Forest Division (Letter 2 WL-Perm-Sanct/NP-2013-FD/715; March 20, 2013) for granting permission to carry out this study. The following experts are gratefully acknowledged for fish identification: K. Rema Devi, J. D. M. Knight, J. A. Johnson, and C. P. Shaji. Sandeep Pulla (Centre for Ecological Sciences, Indian Institute of Science) and Milind Bunyan (Ashoka Trust for Research in Ecology and the Environment [ATREE]) helped with time-series analyses. Sheethal V. R. processed raw data. Supriya Guruprasad, Sudarshan, Alaknanda B., and Durga Mahapatra (Centre for Ecological Sciences) helped with water analysis in the initial stage. Madhura Niphadkar and M. Muneeswaran (ATREE Eco-informatics Lab) offered timely help with GIS. Anuradha Batabyal kindly examined the corrected proof. S. Vaidyanathan (Foundation for Ecological Research, Advocacy, and Learning, Bangalore) provided APHRODITE rainfall data for the study region. Sharachachandra Lele shared stream discharge data for the Khanapur gauging station. Under an Indo-US 21st Century Knowledge Initiative Grant, V.A. received several useful and constructive manuscript comments from Barry R. Noon and Yoichiro Kanno (Colorado State University, Fort Collins). The field work would not have been completed without support from Appasab, Chandregowda, Laxman, Sheshappa, and Iswar Gowda Patil. This study was financially supported by Inlaks Shivdasani's Ravi Sankaran Small Grant; the International Foundation for Science, Sweden (Grant A/5209-1); and Idea Wild, USA, to V.A. Financial support was also given by Ecosystem Services for Poverty Alleviation, UK (Grant NE/003924/1); the Royal Norwegian Embassy (Grant ND-3025-12/0050); and the Ministry of Earth Sciences, Government of India (Grant MoES/NERC/16/02/10 PC-II), to J.K. and S.B. Authors' contributions are as follows: V.A., K.S., S.B., and J.K. conceived and designed the study; V.A. conducted the data collection and analysis; N.K., S.B., K.S., and J.K. helped in the analysis; and V.A., N.K., S.B., K.S., and J.K. wrote the paper. There is no conflict of interest declared in this article.

ORCID

Vidyadhar Atkore D https://orcid.org/0000-0002-8404-630X

REFERENCES

- Aarts, B. G. W., and P. H. Nienhuis. 2003. Fish zonations and guilds as the basis for assessment of ecological integrity of large rivers. Hydrobiologia 500:157–178.
- Abraham, R. K., and N. Kelkar. 2012. Do terrestrial protected areas conserve freshwater fish diversity? Results from the Western Ghats of India. Oryx 46:544–553.
- Ahmad, S., M. Muralidharan, M. Venkateshwarlu, and M. Arunachalam. 2013. Distribution pattern, endemism, threat status and conservation measures of fishes in the Tunga and Bhadra rivers of Western Ghats, India. Environmental Biology of Fishes 96:1245–1256.
- American Fisheries Society and American Society of Ichthyologists and Herpetologists. 2003. Guidelines for the use of fishes in research. American Fisheries Society, Bethesda, Maryland.
- Anderson, E. P., M. C. Freeman, and C. M. Pringle. 2006. Ecological consequences of hydropower development in Central America: impacts of small dams and water diversion on neotropical stream fish assemblages. River Research and Applications 22:397–411.
- Arunachalam, M. 2000. Assemblage structure of stream fishes in the Western Ghats (India). Hydrobiologia 430:1–31.
- Atkore, V. M. 2017. Drivers of fish diversity and turnover across multiple spatial scales: implications for conservation in the Western Ghats, India. Doctoral dissertation. Manipal University, Manipal, Karnataka, India.
- Atkore, V., N. Kelkar, and J. Krishnaswamy. 2017. Assessing the recovery of fish assemblages downstream of hydrological barriers in India's Western Ghats. River Research and Applications 33:1026–1036.
- Baron, J. S., N. L. Poff, P. L. Angermeier, C. N. Dahm, P. H. Gleick, N. G. Hairston Jr., R. B. Jackson, C. A. Johnston, B. D. Richter, and A. D. Steinman. 2003. Sustaining healthy freshwater ecosystems. Issues in Ecology 10:1–18.
- Bhat, A. 2002. A study of the diversity and ecology of freshwater fishes of four river systems of the Uttara Kannada District, Karnataka, India. Doctoral dissertation. Indian Institute of Science, Bangalore, Karnataka.
- Bhat, A. 2004. Patterns in the distribution of freshwater fishes in rivers of central Western Ghats, India and their associations with environmental gradients. Hydrobiologia 529:83–97.
- Bhat, A. 2005. Ecomorphological correlates in tropical stream fishes of southern India. Environmental Biology of Fishes 73:211–225.
- Bhat, A., and A. E. Magurran. 2007. Does disturbance affect the structure of tropical fish assemblages? A test using null models. Journal of Fish Biology 70:623–629.
- Bhimachar, B. S. 1945. Zoogeographical divisions of the Western Ghats as evidenced by the distribution of hill stream fishes. Current Science 1:12–16.

- Borcard, D., F. Gillet, and P. Legendre. 2011. Numerical ecology with R. Springer, Montreal.
- Brasher, A. M. D. 2003. Impacts of human disturbances on biotic communities in Hawaiian streams. BioScience 53:1052–1060.
- Bunn, E. S., and A. H. Arthington. 2002. Basic principles and ecological consequences of altered flow regimes for aquatic biodiversity. Environmental Management 25:492–507.
- Central Ground Water Board. 2007. Ground water information booklet, Belgaum district, Karnataka. Government of India, Ministry of Water Resources, Central Ground Water Board, South Western Region, Bangalore, Karnataka.
- Chakrabarty, M., and S. Homechaudhuri. 2013. Fish guild structure along a longitudinally-determined ecological zonation of Teesta, an eastern Himalayan river in West Bengal, India. Arxius de Miscellània Zoològica 11:196–213.
- Chapman, D., editor. 1996. Water quality assessment—a guide to the use of biota, sediments and water in environmental monitoring, 2nd edition. Chapman and Hall, Cambridge, UK.
- Chu, L., W. Wang, R. Zhu, Y. Yan, Y. Chen, and L. Wang. 2015. Variation in fish assemblages across impoundments of low-head dams in headwater streams of the Qingyi River, China: effects of abiotic factors and native invaders. Environmental Biology of Fishes 98: 101–112.
- Cincotta, R. P., J. Wisnewski, and R. Engelman. 2000. Human population in the biodiversity hotspots. Nature 404:990–992.
- Clarke, K. R. 1993. Non-parametric multivariate analyses of changes in community structure. Austral Ecology 18:117–143.
- Collins, R. A., K. F. Armstrong, R. Meier, Y. Yi, S. D. J. Brown, R. H. Cruickshank, S. Keeling, and C. Johnston. 2012. Barcoding and border biosecurity: identifying cyprinid fishes in the aquarium trade. PLoS One [online serial] 7:e28381.
- Costa, M. R., T. M. Mattos, J. L. Borges, and F. G. Araújo. 2013. Habitat preferences of common native fishes in a tropical river in southeastern Brazil. Neotropical Ichthyology 11:871–880.
- Cunningham, M. E., D. F. Markle, V. G. Watral, M. L. Kent, and L. R. Curtis. 2005. Patterns of fish deformities and their association with trematode cysts in the Willamette River, Oregon. Environmental Biology of Fishes 73:9–19.
- Dahanukar, N., and R. Raghavan. 2013. Freshwater fishes of the Western Ghats: Checklist v1.0 August 2013. Min 1:6–16.
- Dandekar, P. 2012. "Damning" the Western Ghats (presentation). Save the Western Ghats Conclave, Mahabaleshwar. South Asia Network on Dams, Rivers, and People, Delhi, India. Available: https://sandrp. files.wordpress.com/2018/03/damming_the_western_ghats_presentation_ swgm_december2012.pdf. (April 2020).
- Daniels, R. J. R. 2002. Freshwater fishes of Peninsular India. Universities Press India, Hyderabad.
- Darwall, W., K. Smith, D. Allen, M. Seddon, G. McGregor Reid, V. Clausnitzer, and V. J. Kalkman. 2008. Freshwater biodiversity—a hidden resource under threat. Pages 43–54 in J.-C. Vié, C. Hilton-Taylor, and S. N. Stuart, editors. The 2008 review of the IUCN Red List of Threatened Species. International Union for Conservation of Nature, Gland, Switzerland.
- Das, A., J. Krishnaswamy, K. S. Bawa, M. C. Kiran, V. Srinivas, N. S. Kumar, and K. U. Karanth. 2006. Prioritisation of conservation areas in the Western Ghats, India. Biological Conservation 133: 16–31.
- Das, M. K., and S. Samanta. 2006. Application of an index of biotic integrity (IBI) to fish assemblages of the tropical Hooghly estuary. Indian Journal of Fisheries 53:47–57.
- Das, M. K., A. P. Sharma, K. K. Das, R. K. Tyagi, V. R. Suresh, M. Naskar, and A. B. Akolkar. 2013. Fish diversity, community structure and ecological integrity of the tropical River Ganges, India. Aquatic Ecosystem and Health Management 16:395–407.

- David, A. 1956. Studies on the pollution of the Bhadra River fisheries at Bhadravathi (Mysore state) with industrial effluents. Proceedings of the National Academy of Sciences India 22:1–38.
- De Leeuw, J. J., A. D. Buijse, G. Haidvog, M. Lapinska, R. Noble, R. Repecka, T. Virbickas, W. Wisniewolski, and C. Wolter. 2007. Challenges in developing fish-based ecological assessment methods for large floodplain rivers. Fisheries Management and Ecology 14: 483–494.
- De Silva, S. S., P. R. T. Cumaranatunga, and C. D. De Silva. 1979. Food, feeding ecology and morphological features associated with feeding of four co-occurring cyprinids (Pisces: Cyprinidae). Netherlands Journal of Zoology 30:54–73.
- Dudgeon, D. 2000. Large-scale hydrological changes in tropical Asia: prospects for riverine biodiversity: the construction of large dams will have an impact on the biodiversity of tropical Asian rivers and their associated wetlands. BioScience 50:793–806.
- Dudgeon, D. 2010. Prospects for sustaining freshwater biodiversity in the 21st century: linking ecosystem structure and function. Current Opinion in Environmental Sustainability 2:422–430.
- Dudgeon, D., A. H. Arthington, M. O. Gessner, Z. Kawabata, D. J. Knowler, C. Lévêque, R. J. Naiman, A. H. Prieur-Richard, D. Soto, M. L. Stiassny, and C. A. Sullivan. 2006. Freshwater biodiversity: importance, threats, status and conservation challenges. Biological Reviews 81:163–182.
- Fricke, R., W. N. Eschmeyer, and der van Laan R., editors. 2020. Eschmeyer's catalog of fishes [online database]. California Academy of Sciences, San Francisco.
- Froese, R., and D. Pauly. 2016. FishBase [online database]. Available: www.fishbase.org. (April 2020).
- Ganasan, V., and R. M. Hughes. 1998. Application of an index of biological integrity (IBI) to fish assemblages of the rivers Khan and Kshipra (Madhya Pradesh), India. Freshwater Biology 40:367–383.
- Gandini, C. V., F. A. C. Sampaio, and P. S. Pompeu. 2014. Hydropeaking effects of on the diet of a neotropical fish community. Neotropical Ichthyology 12:795–802.
- Gido, K., and D. A. Jackson, editors. 2010. Community ecology of stream fishes: concepts, approaches, and techniques. American Fisheries Society, Symposium 73, Bethesda, Maryland.
- Gilliam, J. F., D. F. Fraser, and M. Alkins-Koo. 1993. Structure of a tropical stream fish community: a role for biotic interactions. Ecology 74:1856–1870.
- Gopal, B. 2013. Environmental flow: an introduction for water resource managers. National Institute of Ecology, Delhi, India.
- Grubh, A. R., and K. O. Winemiller. 2004. Ontogeny of scale feeding in the Asian glassfish *Chanda nama* (Ambassidae). Copeia 2004:903–907.
- Grubh, A. R., and K. O. Winemiller. 2018. Spatiotemporal variation in wetland fish assemblages in the Western Ghats region of India. Knowledge and Management of Aquatic Ecosystems 419:35.
- Han, J. H., W. K. Paek, and K. G. An. 2016. Efficiency comparisons of fish sampling gears for lentic ecosystem health assessments in Korea. Journal of Asia Pacific Biodiversity 9:412–421.
- Haur, F. R., and G. Lamberti. 2007. Methods in stream ecology, volume 2: ecosystem function. Academic Press, New York.
- Heller, E., J. M. Rhemtulla, S. Lele, M. Kalacska, S. Badiger, R. Sengupta, and N. Ramankutty. 2012. Mapping crop types, irrigated areas and cropping intensities in heterogenous landscapes of southern India using multi-temporal medium resolution imagery: implications for assessing water use in agriculture. Photogrammetric Engineering and Remote Sensing 78:815–827.
- Hoeinghaus, D. J., A. A. Agostinho, L. C. Gomes, F. M. Pelicice, E. K. Okada, J. D. Latini, E. A. L. Kashiwaqui, and K. O. Winemiller. 2009. Effects of river impoundment on ecosystem services of large tropical rivers: embodied energy and market value of artisanal fisheries. Conservation Biology 23:1222–1231.

- Ibrahampurkar, M. M. 2012. Hydrological and hydrogeological evaluation of Mhadei River watershed in Goa and Karnataka. Doctoral dissertation. Goa University, Panjim, India.
- IUCN (International Union for Conservation of Nature). 2011. Guidelines for appropriate uses of IUCN Red List data: incorporating the guidelines for reporting on proportion threatened and the guidelines on scientific collecting of threatened species, version 2. IUCN, Gland, Switzerland.
- Jackson, D. C., and G. Marmulla. 2001. The influence of dams on river fisheries. FAO (Food and Agriculture Organization of the United Nations) Fisheries Technical Paper 419:1–44.
- Jackson, D. A., P. R. Peres-Neto, and J. D. Olden. 2001. What controls who is where in freshwater fish communities—the roles of biotic, abiotic, and spatial factors. Canadian Journal of Fisheries and Aquatic Sciences 58:157–170.
- Jayaram, K. C. 2010. The freshwater fishes of the Indian region. Narendra Publishing House, Delhi, India.
- Johnson, J. A., and M. Arunachalam. 2010. Habitat uses of fishes in streams of Kalakad Mundanthurai Tiger Reserve, India. International Journal of Ecology and Development 17:34–47.
- Johnson, J. A., and M. Arunachalam. 2012. Feeding habit and food partitioning in a stream fish community of Western Ghats, India. Environmental Biology of Fishes 93:51–60.
- Jumani, S., S. Rao, N. Kelkar, S. Machado, J. Krishnaswamy, and S. Vaidyanathan. 2018. Fish community responses to stream flow alterations and habitat modifications by small hydropower projects in the Western Ghats biodiversity hotspot, India. Aquatic Conservation: Marine and Freshwater Ecosystems 28:979–993.
- Kanno, Y., and J. C. Vokoun. 2010. Evaluating effects of water withdrawals and impoundments on fish assemblages in southern New England streams, USA. Fisheries Management and Ecology 17:272– 283.
- Konar, M., M. J. Todd, R. Muneepeerakul, A. Rinaldo, and I. Rodriguez-Iturbe. 2013. Hydrology as a driver of biodiversity: controls on carrying capacity, niche formation, and dispersal. Advances in Water Resources 51:317–325.
- Krishnaswamy, J., M. Bunyan, V. K. Mehta, N. Jain, and K. U. Karanth. 2006. Impact of iron ore mining on suspended sediment responses in a tropical catchment in Kudremukh, Western Ghats, India. Forest Ecology and Management 224:187–198.
- Kundu, N., D. Mazumdar, and S. Homechaudhuri. 2014. Seasonal changes in fish assemblages and trophic guild in selected interconnected rivers in eastern India. Indian Journal of Fisheries 61:35–44.
- Larinier, M. 2001. Environmental issues, dams and fish migration. FAO (Food and Agriculture Organization of the United Nations) Fisheries Technical Paper 419:45–90.
- Lowe-McConnell, R. H. 1975. Fish communities in tropical freshwaters their distribution, ecology and evolution. Longman, London.
- Lowe-McConnell, R. H. 1987. Ecological studies in tropical fish communities. Cambridge University Press, Cambridge, UK.
- Lujan, N. K., and K. W. Conway. 2015. Life in the fast lane: a review of rheophily in freshwater fishes. Pages 107–136 in R. Riesch, M. Tobler, and M. Plath, editors. Extremophile fishes. Springer, Cham, Switzerland.
- Macnaughton, C. J., C. Senay, I. Dolinsek, G. Bourque, A. Maheu, G. Lanthier, S. Harvey-Lavoie, J. Asselin, P. Legendre, and D. Boisclair. 2016. Using fish guilds to assess community responses to temperature and flow regimes in unregulated and regulated Canadian rivers. Freshwater Biology 61:1759–1772.
- Malkhede, S. K. 2003. Working plan for Belgaum Forest Division (2002–2003 to 2011–2012). Belgaum Forest Division, Belgaum, Karnataka, India.
- Malmqvist, B., and S. Rundle. 2002. Threats to the running water ecosystems of the world. Environmental Conservation 29:134–153.

- Mantel, S. K., D. A. Hughes, and N. W. Muller. 2010. Ecological impacts of small dams on South African rivers part I: drivers of change—water quantity and quality. Water SA (South Africa) 36:351–360.
- Matthews, M. J. 1998. Patterns in freshwater ecology. Kluwer Academic Publishers, Norwell, Massachusetts.
- McDonald, R. I., P. Green, D. Balk, B. M. Fekete, C. Revenga, M. Todd, and M. Montgomery. 2011. Urban growth, climate change, and freshwater availability. Proceedings of the National Academy of Sciences of the United States of America 108:6312–6317.
- Merz, S. K. 2013. Characterising the relationship between water quality and water quantity. Department of Agriculture and Water Resources, Canberra, Australia.
- Mims, M. C., and J. D. Olden. 2012. Life history theory predicts fish assemblage response to hydrologic regimes. Ecology 93:35–45.
- Mims, M. C., and J. D. Olden. 2013. Fish assemblages respond to altered flow regimes via ecological filtering of life history strategies. Freshwater Biology 58:50–62.
- Moreno, C. E., and P. Rodriguez. 2010. A consistent terminology for quantifying species diversity? Oecologia 163:279–282.
- Mouillot, D., N. A. J. Graham, S. Villéger, N. W. H. Mason, and D. R. Bellwood. 2013. A functional approach reveals community responses to disturbances. Trends in Ecology and Evolution 28:167–177.
- Muller, M., J. Pander, and J. Geist. 2011. The effects of weirs on structural stream habitat and biological communities. Journal of Applied Ecology 48:1450–1461.
- Nel, J. L., D. J. Roux, G. Maree, C. J. Kleynhans, J. Moolman, B. Reyers, M. Rouget, and R. M. Cowling. 2007. Rivers in peril inside and outside protected areas: a systematic approach to conservation assessment of river ecosystems. Diversity and Distributions 13:341–352.
- Oliveira, J. M., P. Segurado, J. M. Santos, A. Teixeira, M. T. Ferreira, and R. V. Cortes. 2012. Modelling stream fish functional traits in reference conditions: regional and local environmental correlates. PLoS One [online serial] 7:e45787.
- Pease, A. A., J. M. Taylor, K. O. Winemiller, and R. S. King. 2011. Multiscale environmental influences on fish assemblage structure in central Texas streams. Transactions of the American Fisheries Society 140:1409–1427.
- Poff, N. L., and J. D. Allan. 1995. Functional organization of stream fish assemblages in relation to hydrological variability. Ecology 76:606–627.
- Poff, N. L., and J. K. H. Zimmerman. 2010. Ecological responses to altered flow regimes: a literature review to inform the science and management of environmental flows. Freshwater Biology 55:194–205.
- Pool, T. K., J. D. Olden, J. B. Whittier, and C. P. Paukert. 2010. Environmental drivers of fish functional diversity and composition in the lower Colorado River basin. Canadian Journal of Fisheries and Aquatic Sciences 67:1791–1807.
- Pringle, C. M. 2001. Hydrologic connectivity and the management of biological reserves: a global perspective. Ecological Applications 11:981–998.
- R Development Core Team. 2015. R: a language and environment for statistical computing. R Foundation for Statistical Computing, Vienna.
- Raghavan, R., G. Prasad, P. H. A. Ali, and B. Pereira. 2008. Fish fauna of Chalakudy River, part of Western Ghats biodiversity hotspot, Kerala, India: patterns of distribution, threats and conservation needs. Biodiversity and Conservation 17:3119–3131.
- Rao, S. T. 2016. Response of tropical stream fish assemblages to small hydropower induced flow alteration in the Western Ghats, Karnataka. Master's thesis. Tata Institute of Fundamental Research, Mumbai, Maharashtra, India.
- Reid, G. M., T. Contreras MacBeath, and K. Csatádi. 2013. Global challenges in freshwater-fish conservation related to public aquariums and the aquarium industry. International Zoo Yearbook 47:6–45.

- Rema Devi, K., T. J. Indra, B. E. Yadav, M. B. Raghunathan, S. Krishnan, and S. S. Jadhav. 2013. Freshwater fishes. Pages 239–276 *in* Fauna of Karnataka. Zoological Survey of India, State Fauna Series 21, Kolkata.
- Rowe, D. C. 2007. Relationships of fish assemblages, instream physical habitat, and landscape characteristics of wadeable Iowa streams. Master's thesis. Iowa State University, Ames.
- Sannadurgappa, D. 2010. Water quality and human influence on coastal ecosystem of south India. Balwois, Ohrid, Republic of Macedonia.
- Schlosser, I. J. 1991. Stream fish ecology: a landscape perspective. BioScience 41:704–712.
- Shen, Y., H. Cao, M. Tang, and H. Deng. 2017. The human threat to river ecosystems at the watershed scale: an ecological security assessment of the Songhua River basin, northeast China. Water 9:219.
- Simberloff, D., and D. Tamar. 1991. The guild concept and the structure of ecological communities. Annual Review of Ecology and Systematics 22:115–143.
- Snyder, D. E. 2003. Electrofishing and its harmful effects on fish. U.S. Geological Survey, Information and Technology Report 2003-0002, Fort Collins, Colorado.
- Strayer, D. L., and D. Dudgeon. 2010. Freshwater biodiversity conservation: recent progress and future challenges. Journal of the North American Benthological Society 29:344–358.
- Sun, P. L., W. E. Hawkins, R. M. Overstreet, and N. J. Brown-Petersen. 2009. Morphological deformities as biomarkers in fish from contaminated rivers in Taiwan. International Journal of Environmental Research and Public Health 6:2307–2331.
- Tejerina-Garro, F. L., M. Maldonado, C. Ibanez, D. Pont, N. Roset, and T. Oberdorff. 2005. Effects of natural and anthropogenic environmental changes on riverine fish assemblages: a framework for ecological assessment of rivers. Brazilian Archives of Biology and Technology 48:91–108.
- Vannote, R. L., G. W. Minshall, K. W. Cummins, J. R. Sedell, and C. E. Cushing. 1980. The river continuum concept. Canadian Journal of Fisheries and Aquatic Sciences 37:130–137.
- Vasconcelos, L. P., D. C. Alves, and L. C. Gomes. 2014. Fish reproductive guilds downstream of dams. Journal of Fish Biology 85:1489– 1506.
- Villéger, S. 2008. Dynamique de la diversité fonctionnelle des communautés de poissons (Lagune de Terminos, Mexique). Doctoral dissertation. University of Montpellier SupAgro, Montpellier, France.
- Vorosmarty, C. J., P. B. McIntyre, M. O. Gessner, D. Dudgeon, A. Prusevich, P. Green, S. Glidden, S. E. Bunn, C. A. Sullivan, C. Reidy Liermann, and P. M. Davies. 2010. Global threats to human water security and river biodiversity. Nature 467:555–561.
- Water Dispute Tribunal. 2018. The report-cum-decision of the Mahadayi Water Dispute Tribunal (under Section 5[2] of the Inter-State River Water Disputes Act, 1956) in the matter of reference no. 1 of 2011

relating to water disputes of the inter-state River Mahadayi and the river valley of between the State of Goa and the State of Karnataka and the State of Maharashtra, volume 1-III. Mahadayi Water Dispute Tribunal, New Delhi, India.

- Wei, G. L., Z. Yang, B. Cui, B. Li, H. Chen, J. Bai, and S. Dong. 2009. Impact of dam construction on water quality and water self-purification capacity of the Lancang River, China. Water Resource Management 23:1763–1780.
- Welcomme, R. L. 1985. River fisheries. FAO (Food and Agriculture Organization of the United Nations) Fisheries Technical Paper 262.
- Welcomme, R. L., K. O. Winemiller, and I. G. Cowx. 2006. Fish environmental guilds as a tool for assessment of ecological condition of rivers. River Research and Applications 22:377–396.
- Weliange, W. S., and U. S. Amarsinghe. 2007. Relationship between body shape and food habits of fish from three reservoirs of Sri Lanka. Asian Fisheries Science 20:257–270.
- Wilson, J. 1999. Guilds, functional types and ecological groups. Oikos 86:507–522.
- Winemiller, K. O. 1989. Patterns of variation in life history among South American fishes in seasonal environments. Oecologia 81:225–241.
- Winemiller, K. O., A. A. Agostinho, and E. C. Pellegrini. 2008. Fish ecology in tropical streams. Pages 107–146 in D. Dudgeon, editor. Tropical stream ecology. Elsevier/Academic Press, San Diego, California.
- Winemiller, K. O., P. B. McIntyre, L. Castello, E. Fluet-Chouinard, T. Giarrizzo, S. Nam, I. G. Baird, W. Darwall, N. K. Lujan, I. Harrison, M. L. J. Stiassny, R. A. M. Silvano, D. B. Fitzgerald, F. M. Pelicice, A. A. Agostinho, L. C. Gomes, J. S. Albert, E. Baran, M. Petrere Jr., C. Zarfl, M. Mulligan, J. P. Sulivan, C. C. Arantes, L. M. Sousa, A. A. Kening, D. J. Hoeinghaus, M. Sabaj, J. G. Lundberg, J. Armbruster, M. L. Thieme, P. Petry, J. Zuanon, G. Torente Vilara, J. Snoeks, C. Ou, W. Rainboth, C. S. Pavanelli, A. Akama, A. van Soesbergen, and L. Saenz. 2016. Balancing hydropower and biodiversity in the Amazon, Congo, and Mekong. Science 351:128–129.
- Winemiller, K. O., and K. A. Rose. 1992. Patterns of life-history diversification in North American fishes: implications for population regulation. Canadian Journal of Fisheries and Aquatic Sciences 49:2196–2218.
- Wurts, W. A., and M. D. Robert. 1992. Interactions of pH, carbon dioxide, alkalinity and hardness in fish ponds. Southern Regional Aquaculture Center, Stoneville, Mississippi.

SUPPORTING INFORMATION

Additional supplemental material may be found online in the Supporting Information section at the end of the article.